



SR 68/Orange Avenue from N 32nd Street to west of SR 5/US 1

Financial Project ID: 446169-1-52-01 Public Meeting | January 24, 2023

THE PRESENTATION WILL BEGIN AT 6:00 PM



Agenda

- Rules of Engagement
- Project Overview
- Project Location
- Proposed Improvements Scope of Work
- Project Schedule and Cost
- Project Design Plans
- Maintenance of Traffic
- Questions and Answers



Project Team



Leslie Wetherell, P.E.
Project Manager
Florida Department of Transportation
District 4




Brent Lee Shue Ling, P.E. Design Engineer of Record CTS Engineering, Inc.



Leila Franzoi
Public Involvement/Moderator
CTS Engineering, Inc.



Meeting Format



Virtual:

- Tuesday, January 24, 2023
- 6:00 p.m.

In-Person:

- Wednesday, January 25, 2023
- 6:00 p.m.
 River Walk Center
 600 North Indian River Drive
 Fort Pierce, FL 34949



Rules of Engagement



This Public Meeting is being recorded.

If you experience technical difficulties, please type the issue in the Question pane on the control panel to report it, so that a member of our technical support team may assist you.



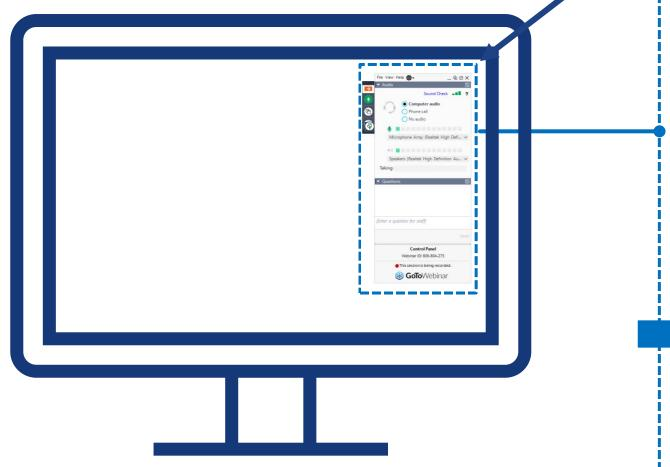
All attendees will remain muted throughout the meeting except for the Open Discussion.

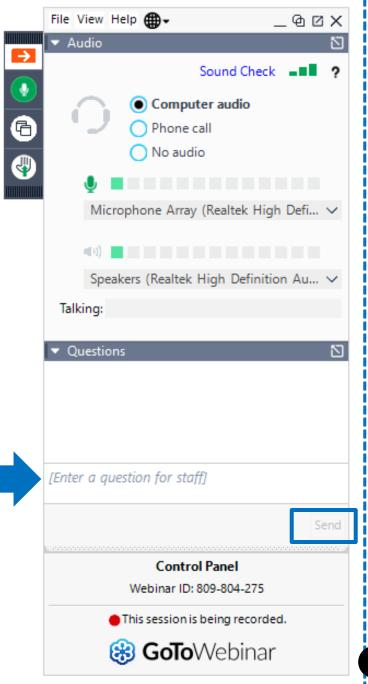


At the end of the presentation attendees are also welcome to submit any questions/comments using the GoToWebinar Question Panel and a member of the team will respond during the question-andanswer portion. To request to speak, click the Raise Hand button on the Control Panel and unmute your microphone when your name is called.



GoToWebinar Control Panel








For Dial-In by Phone Attendees

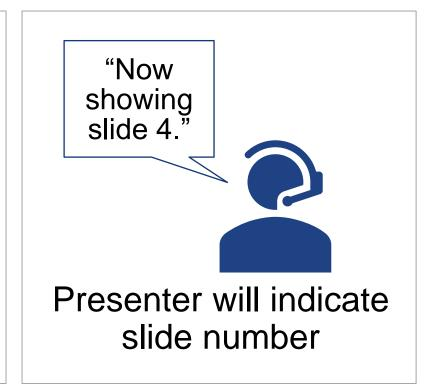
Dial-in attendees are 'listen only'



If you requested or downloaded the presentation



Paper copy of presentation



https://www.d4fdot.com/tcfdot/state_road_68_orange_avenue_resurfacing_restoration_and_rehabilitation.asp



To report a technical issue...



Type in

Question box on

GoToWebinar

Control Panel



Send an email to ffenelus@ctseinc.com



Call (954) 395 2728



Public Notice
















Non-Discrimination Policy

Title VI Compliance

Public participation is solicited without regard to race, color, national origin, age, sex, religion, disability, or family status. Persons wishing to express concerns relative to FDOT compliance with Title VI may do so by contacting:

Sharon Singh Hagyan District Four Title VI Coordinator

3400 West Commercial Boulevard Fort Lauderdale, FL 33309

1 (954) 777-4190

Sharon.SinghHagyan@dot.state.fl.us

Stefan Kulakowski, FCCM, CPM State Title VI Coordinator Equal Opportunity Office

605 Suwanee Street, MS65Tallahassee, FL 32399

(850) 414-4742

stefan.kulakowski@dot.state.fl.us



Written Comments and Questions

Multiple ways to submit:

- Online using GoToWebinar
 Type your comment/question in the Question box
- 2. Online at project website
- 3. By email to Project Manager
- 4. By U.S. mail to Project Manager

Website



https://www.d4fdot.com/tcfdot/state_ro ad_68_orange_avenue_resurfacing_resto ration_and_rehabilitation.asp

Project Manager Contact Information

Leslie Wetherell, P.E.
FDOT District Four
3400 West Commercial Blvd
Fort Lauderdale, FL 33309
Leslie.Wetherell@dot.state.fl.us
954-777-4438

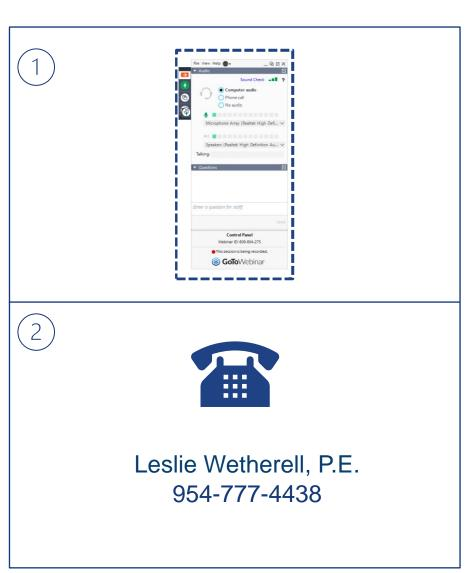


Verbal Comments and Questions

Multiple ways to submit:


Online using GoToWebinar
 Please unmute yourself when called upon

2. By phone, after meeting.





About Your Comments and Questions



All comments and questions are part of the **Public Record**.



Please submit your comments and questions by February 14, 2023.



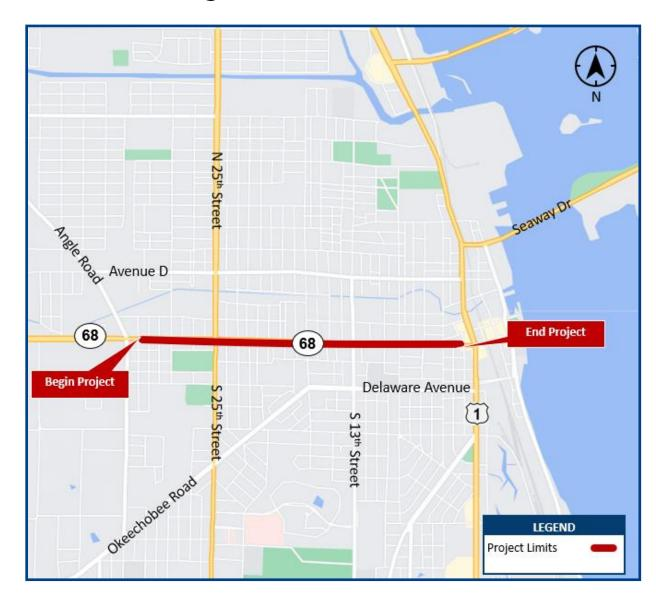
All registrants will receive a link to the **meeting** recording.



Project Overview



Project Location





Project Scope

- Repaving and reconstructing existing pavement
- Installing traffic signal backplates for increased visibility of signal lights
- Upgrading vehicle detection at the signalized intersections of 5th and 7th Streets
- Retrofitting pedestrian lighting at all signalized intersections
- Adding bicycle markings
- Upgrading pavement markings, signs and pedestrian signals
- Adding a marked pedestrian crossing just west of 8th Street
- Removal of a nominal number of parking spots related to safety concerns.







Project Schedule and Cost

Construction Start: Spring 2024

Construction Completion: Spring 2026

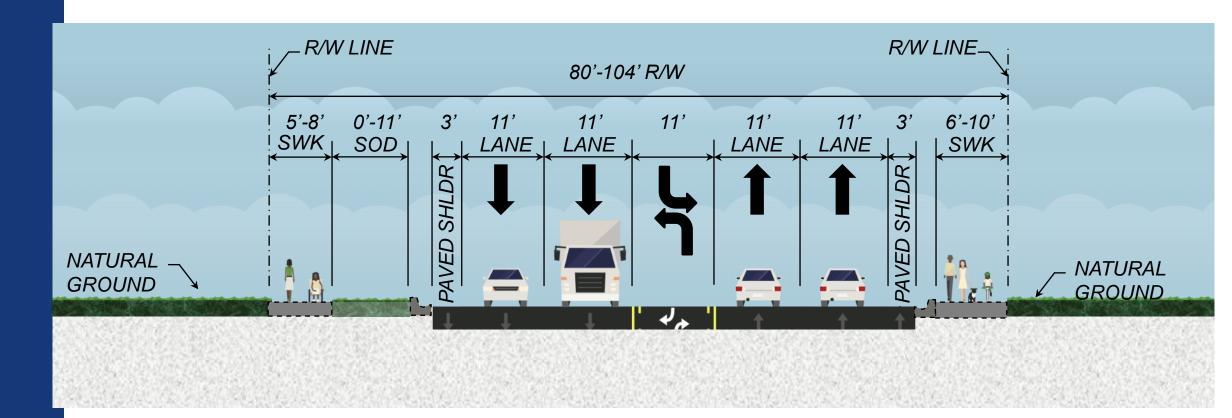
Construction Cost Estimate: \$4.0 Million



Project Design Plans



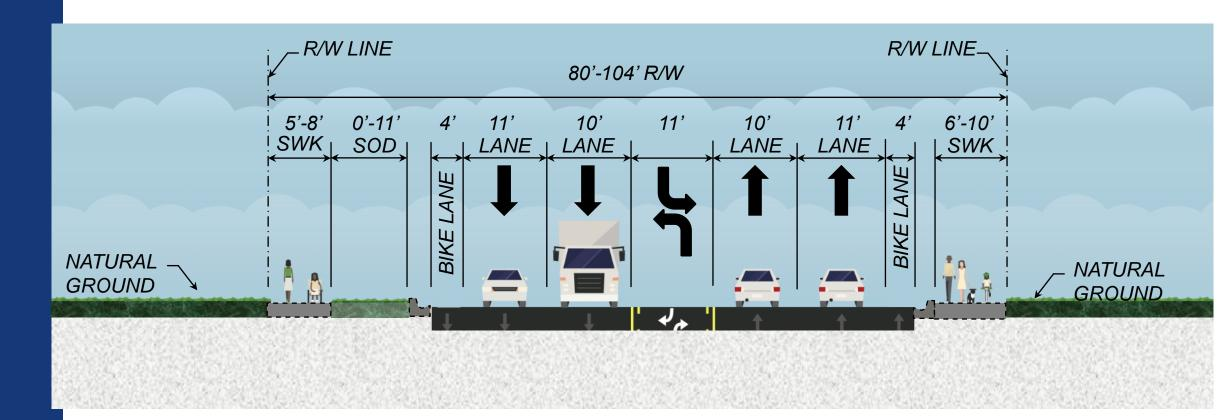
Existing Roadway SR 68/Orange Avenue Section 1



From North 32nd Street to North 13th Street



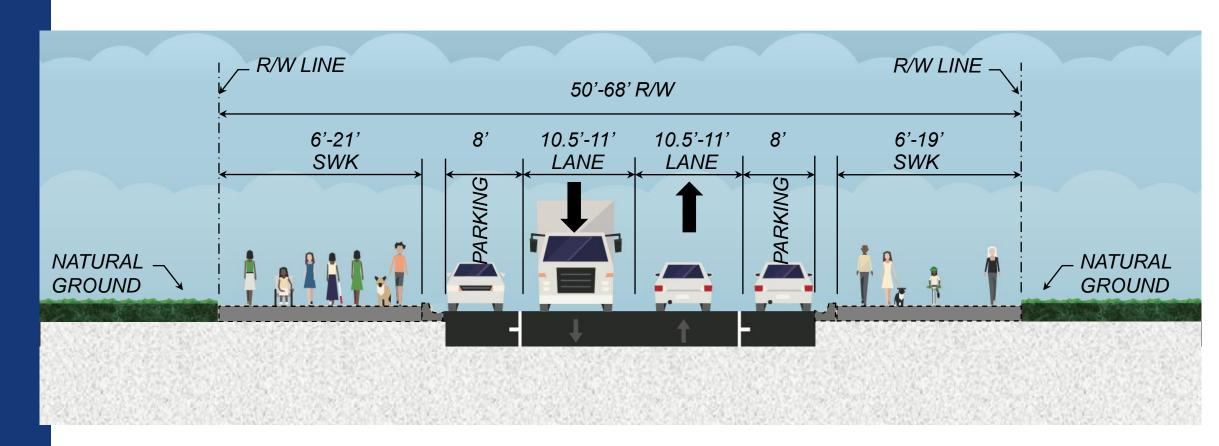
Proposed Roadway SR 68/Orange Avenue Section 1



From North 32nd Street to North 13th Street



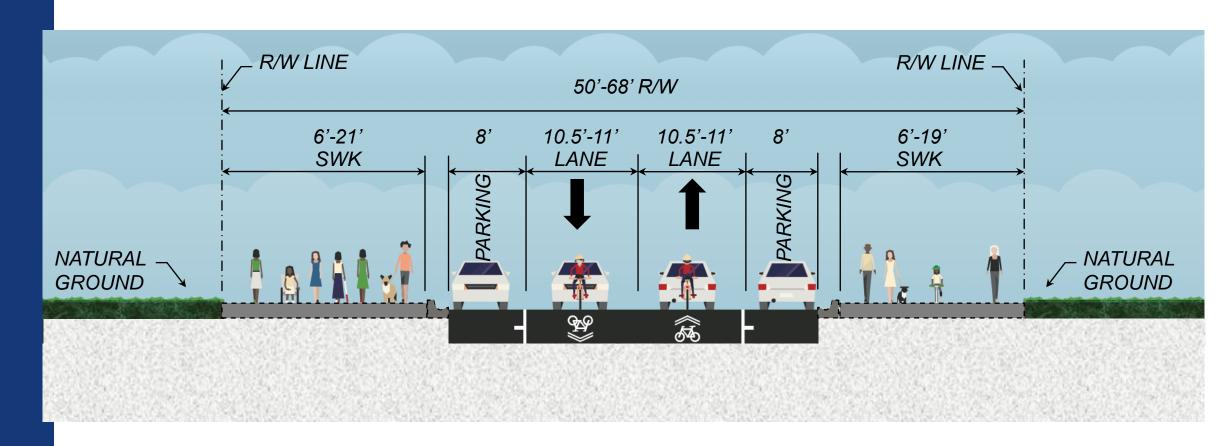
Existing Roadway SR 68/Orange Avenue Section 2



From North 13th Street to SR 5/US 1



Proposed Roadway SR 68/Orange Avenue Section 2



From North 13th Street to SR 5/US 1



Lighting and Signalization Improvements





Retrofitting pedestrian lighting at signalized intersections

Updating pedestrian signals and signage to current standards



Signalization Improvements





Traffic signal backplate installations for increased visibility of signal lights

Vehicle detection upgrades at the signalized intersections of 5th and 7th Streets



Shared Lane Markings (Sharrows)





Sharrows on the travel lanes of SR 68/Orange Avenue in both directions from east of 13th Street to SR 5/US 1



Pedestrian Improvements



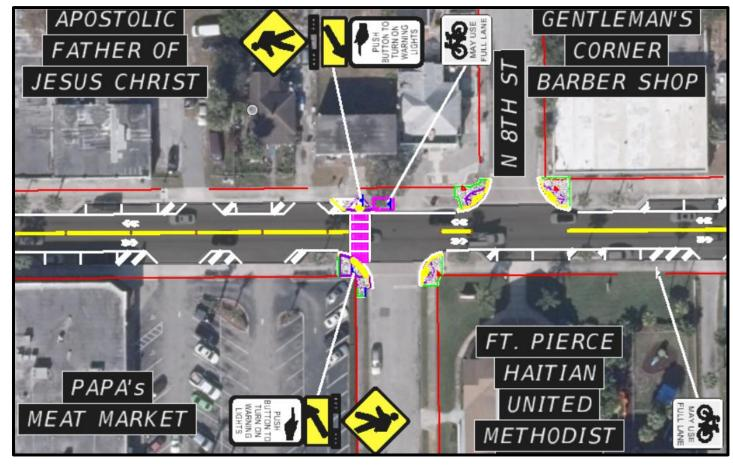


Brick paver detectable warning surface

Special emphasis crosswalks



Pedestrian Improvements





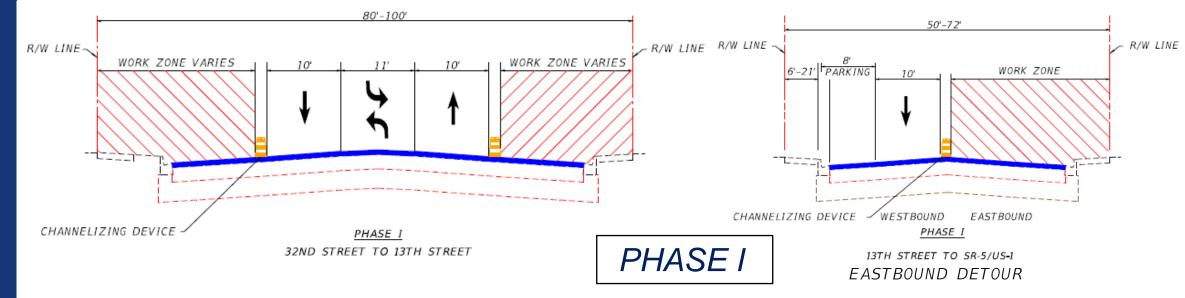
New Pedestrian Crossing RRFB

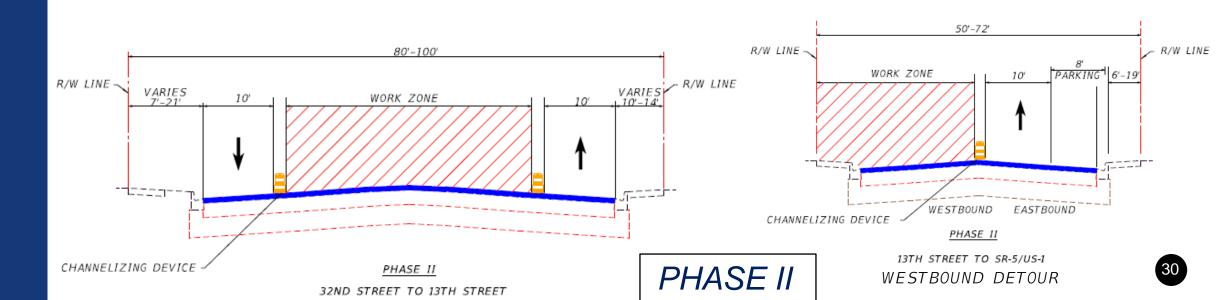




- Work will be done in phases to reduce the impacts of construction in the community
- Regulatory speed established within the work zone is 35 MPH from North 32nd Street to 13th Street and 25 MPH from 13th Street to US 1
- Temporary lane closures will occur during non-peak hours to minimize impacts on traffic
- Detours will be needed between 13th Street and US 1 and are limited to Sunday to Thursday nights from 8:00 PM to 6:00 AM
- Paving activities will be performed at night
- Access to residents and businesses will be maintained at all times during construction

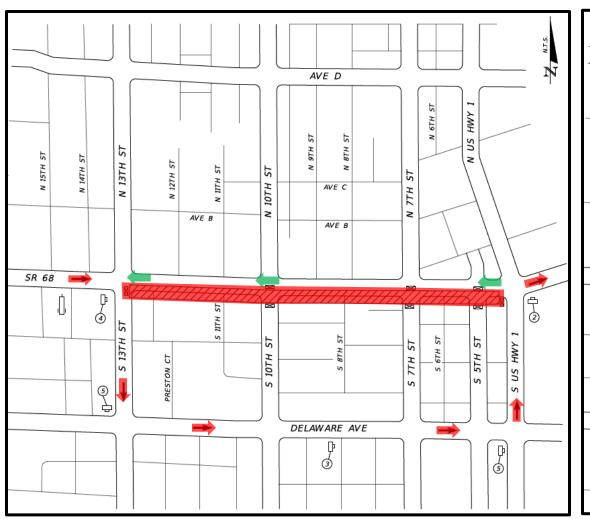


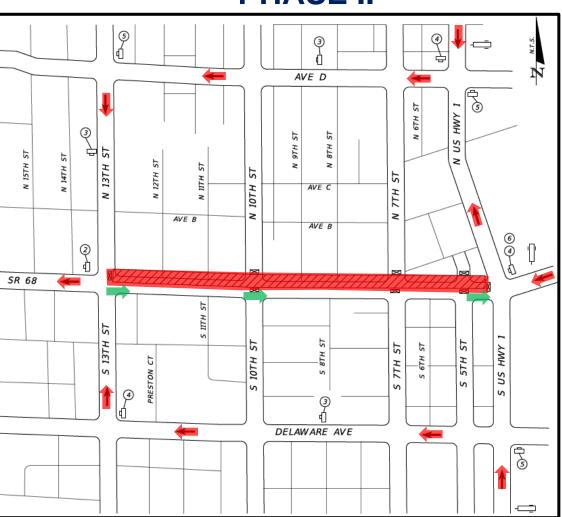






PHASE II





SR 68 Eastbound Detour

SR 68 Westbound Detour



Questions and Answers



Thank you for participating.

Please submit comments and questions by February 14, 2023



Leslie.Wetherell@dot.state.fl.us



Attention: Leslie Wetherell 3400 West Commercial Blvd Fort Lauderdale, FL 33309



954-777-4438

Toll-free (866) 336-8435, ext. 4438



https://www.d4fdot.com/tcfdot/state road 68 orange avenue resurfacing restoration and rehabilitation.asp





Thank You

for attending the Public Meeting on the SR-68 Orange Avenue from N 32nd Street to west of SR 5/US 1 Project